

#### Ministerio de Defensa Nacional

## Dirección General Marítima Autoridad Marítima Colombiana








"Contribution of the General Maritime Authority to the Offshore Exploration program of the National Hydrocarbons Agency"

> Nelson Iván Benito Barrera Defense Advisor 04 General Maritime Directorate



Dirección General Marítima Autoridad Marítima Colombiana

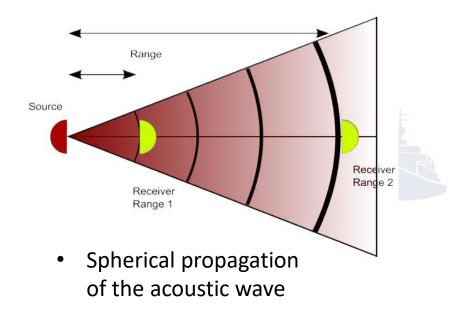


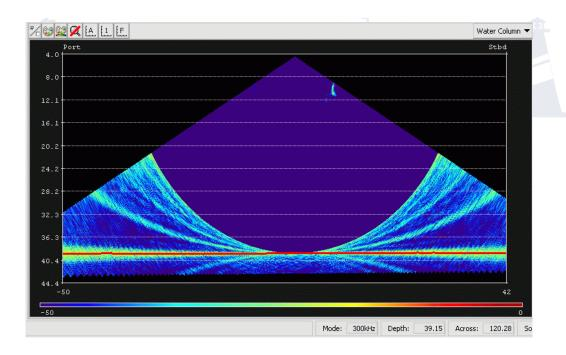


**COLOMBIA** 



## The Sound In The Water Basic Principles of Hydroacoustics



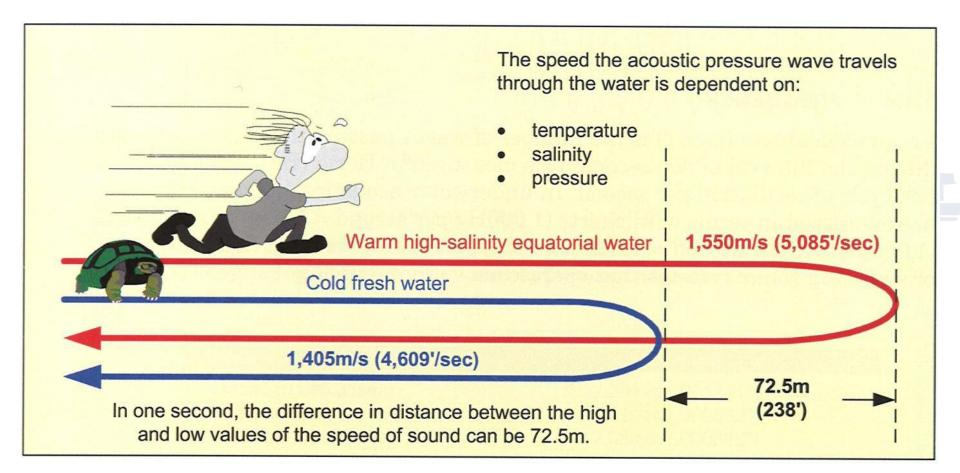




# Dirección General Marítima

Ministerio de Defensa Nacional

## The Sound In The Water Basic Principles of Hydroacoustics

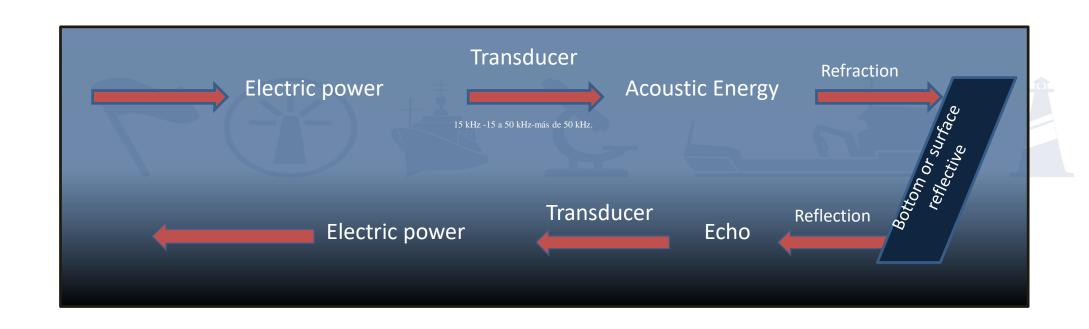




**COLOMBIA** 



## **Sound in Water Theory of Sonars**







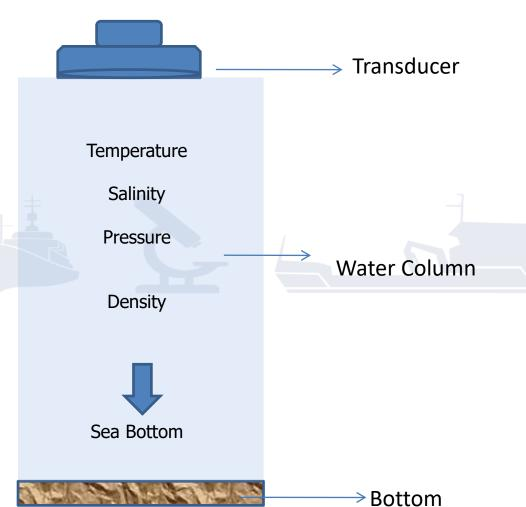
#### **ALL ECHO SOUNDER MEASURE TIME**

$$D = \frac{VT}{2}$$

D = Depth

V = Speed of Sound

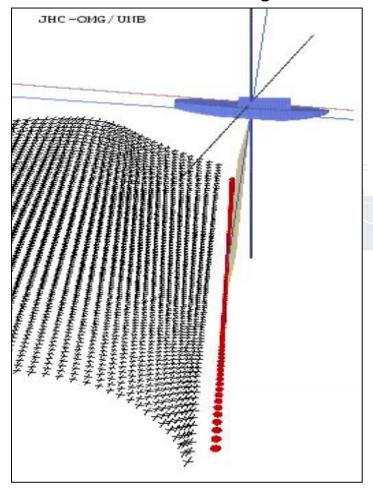
T = Time

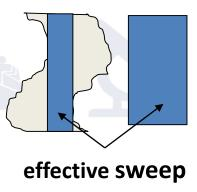


**Sound in Water Theory of Sonars** 

### **Real Time Stabilization Techniques**

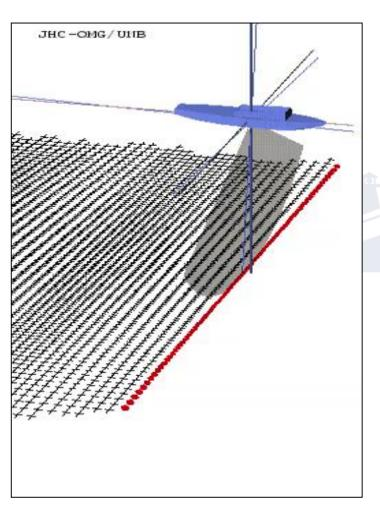
All beams are stabilized according to the Pitch and Roll of the boat.







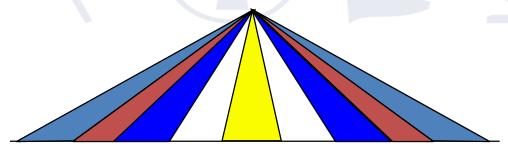




The system is fully stabilized according to Azimuth (Yaw) through the use of transmission sectors.

Sector transmission with frequency coding and individual tilt control.

Simultaneous transmission in all sectors.



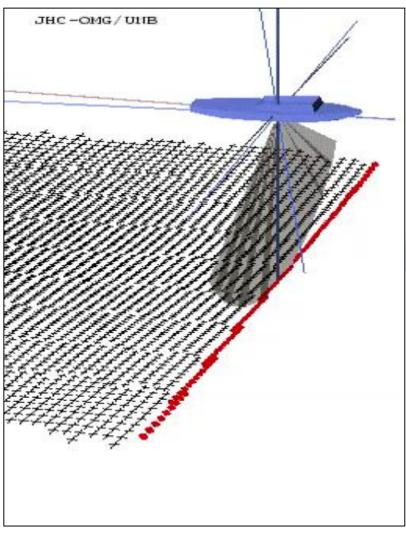
Frequency coding of transmitted beams

9 sectors in deep waters





Autoridad Marítima Colombiana

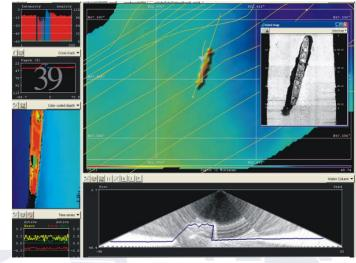


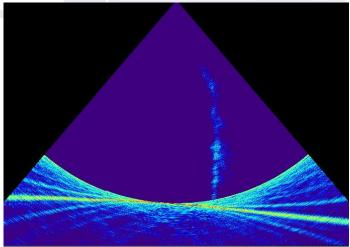




Dirección General Marítima Autoridad Marítima Colombiana



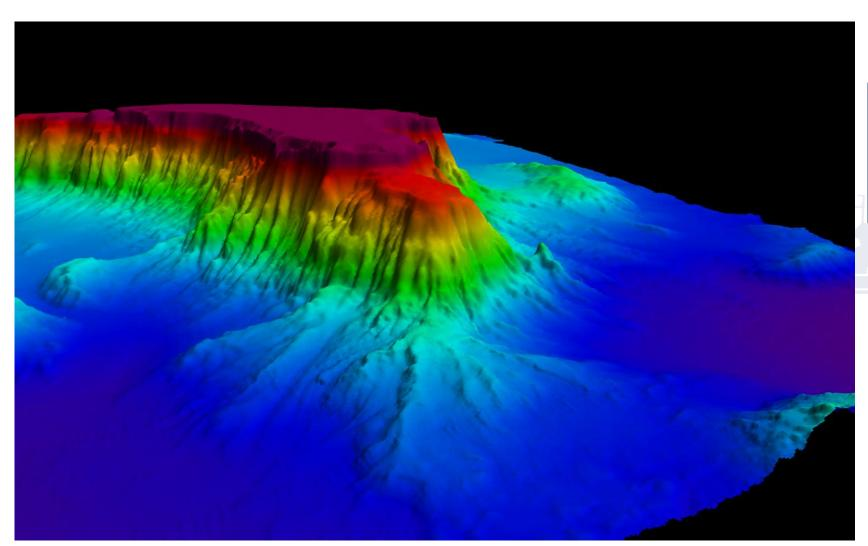




"Consolidemos nuestro país marítimo"







Surface \* .Csar format, with bathymetry point cloud in XYZ format

### **Generated Products**





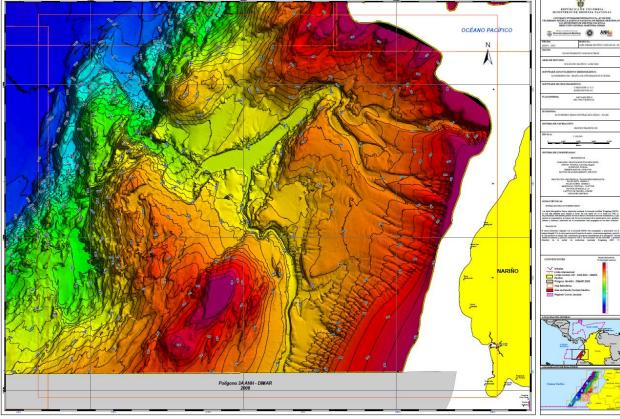
Dirección General Marítima

Autoridad Marítima Colombiana

CARACTERIZACIÓN DEL RELIEVE SUBMARINO PACÍFICO

SUBMARINO PACÍFICO

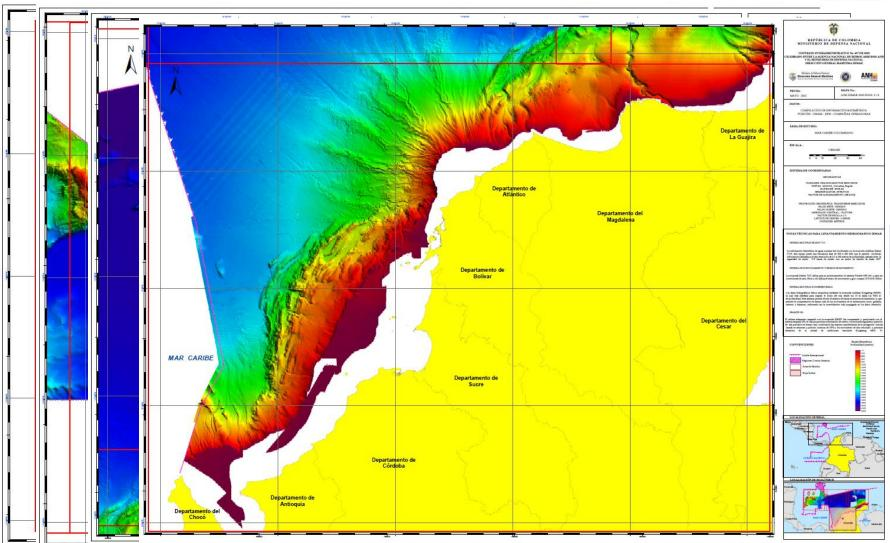
Submarine relief characterization reports resulting from the analysis of underwater geoforms. Maps scale 1:100.000, format ArcGIS, Study Area.



### **Generated Products**







Integration of the bathymetric data of this project with the high resolution bathymetry of the Colombian Caribbean available in the DIMAR databases and EPIS.

#### **Backscatter**



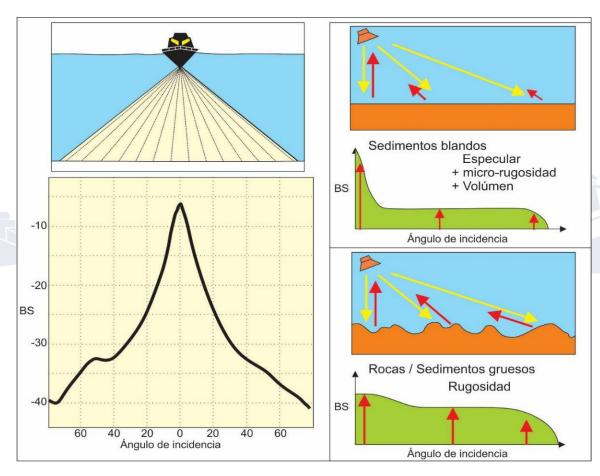


### **Acoustic Response of the Backscatter Seabed**

Is defined as Backscatter to energy returned from an acoustic pulse that has been transmitted through a column of water, to a certain distance and at a certain angle, in a specific area of the seabed.

#### Backscatter depends on:

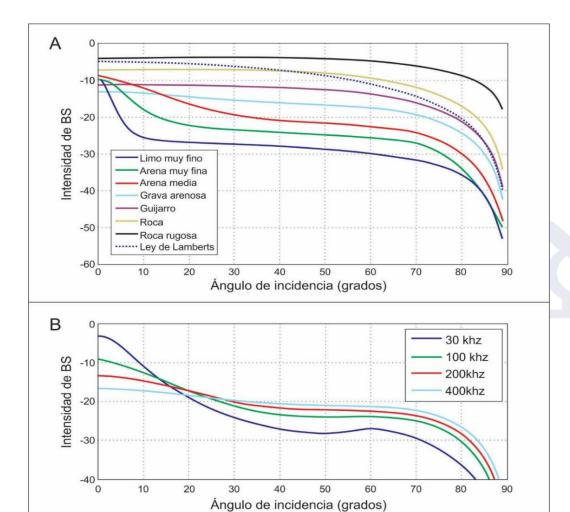
- The reflection coefficient, due to the difference in impedance acoustics between water and seabed materials.
- The volume of Reverb, expressed in terms of the length of wave.
- The roughness of the bottom surface



### **Backscatter**







Angular dependence of the backscatter intensity (BS). Taken and modified from (Lurton & Lamarche, 2015).

Is defined as Backscatter to energy returned from an acoustic pulse that has been transmitted through a column of water, to a certain distance and at a certain angle, in a specific area of the seabed.

#### Backscatter depends on:


- The reflection coefficient.
- The volume of Reverb, expressed in terms of the length of wave.
- The roughness of the bottom surface

### **Generated Products**

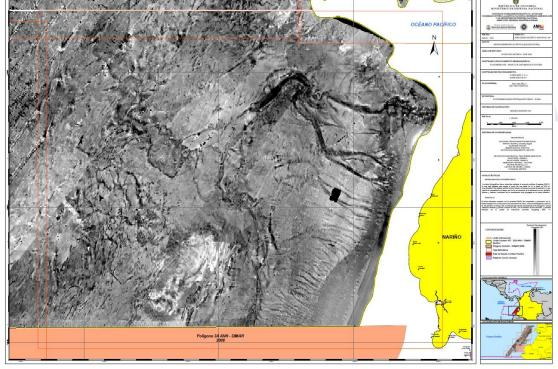




Informe de Resultados de Retrodispersión (BACKSCATTER) PACÍFICO COLOMBIANO



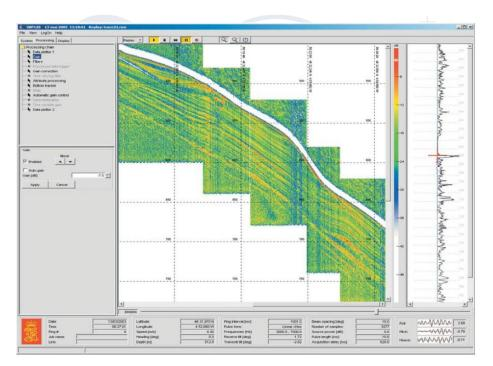
Backscatter Information Results Report. Maps scale 1:100.000, format ArcGIS, Study Area.





#### **Sub Bottom Profiler SBP**

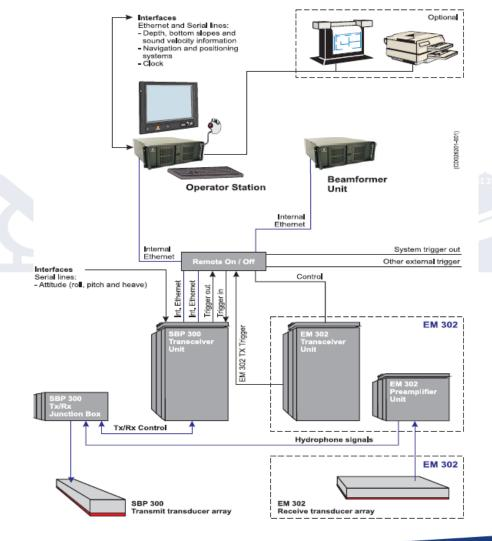
The main application of SBP is to make images of sediment layers and buried objects. It uses low frequencies (between 3.5 kHz and 6.5 kHz) that are capable of traveling through the water column and penetrating the first layers of the seabed (100 meters on average, depending on the hardness of the seabed).







Dirección General Marítima Autoridad Marítima Colombiana

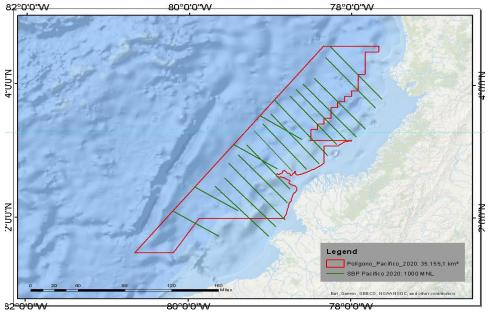




PILACION Y ANÁLISIS DE INFORMACIÓN

SBP PACÍFICO COLOMBIANO

Report on the collection and analysis of information on the identification of sedimentary strata of the seabed



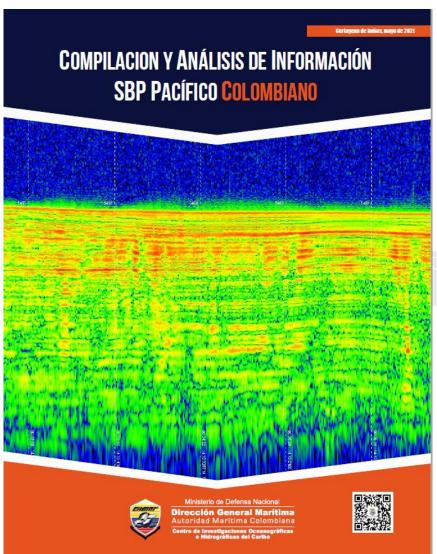
E Onlap

Sedimentos estratificados Onlap

Transgresión de Sedimentos

W

SBP\_LINEA4\_tx0\_rx0\_028-CH1





## **ANH Contracts Background**







## ANH-DIMAR CONTRACTS BACKGROUND

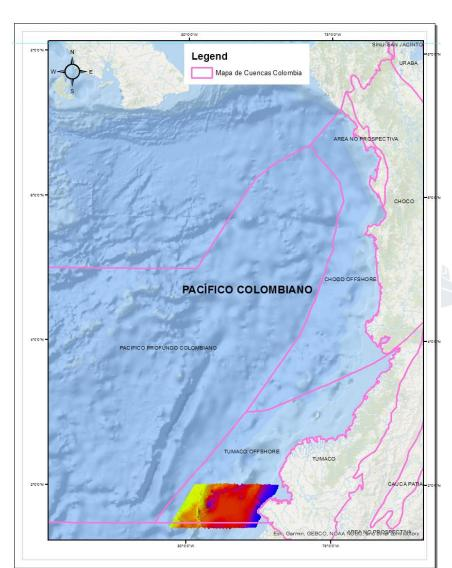


**Dirección General Marítima**Autoridad Marítima Colombiana

## Agreement No. 018 DIMAR – ANH Year 2007 ▲







#### **Contract Value:**

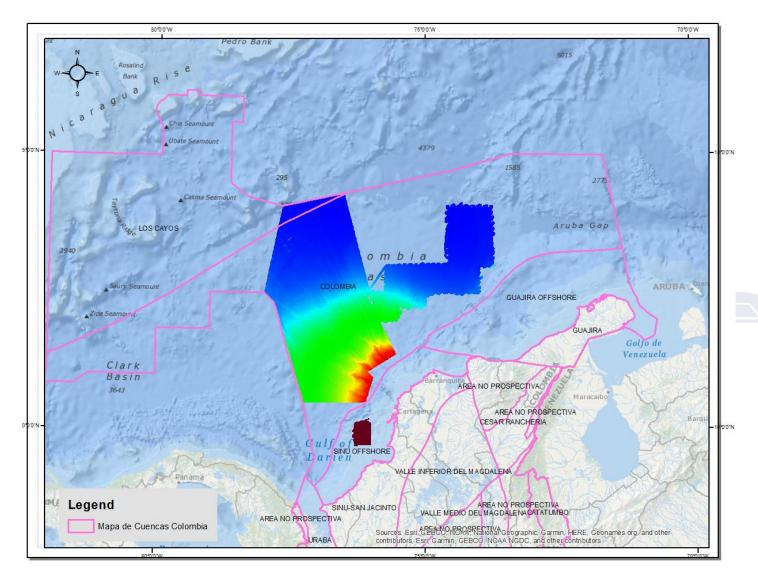
\$ 12.000.164.460 M/CTE

Acquired area: 8.595,78 km<sup>2</sup> MB.

#### **Deliverables:**

Surfaces in format Csar, Data Hidrographic XYZ, Maps GeoTIFF.

### Contract No. 169 DIMAR – ANH Year 2014







#### **Contract Value:**

\$ 17.939.570.880 M/CTE.

Acquired Area: 92.028 km<sup>2</sup>.

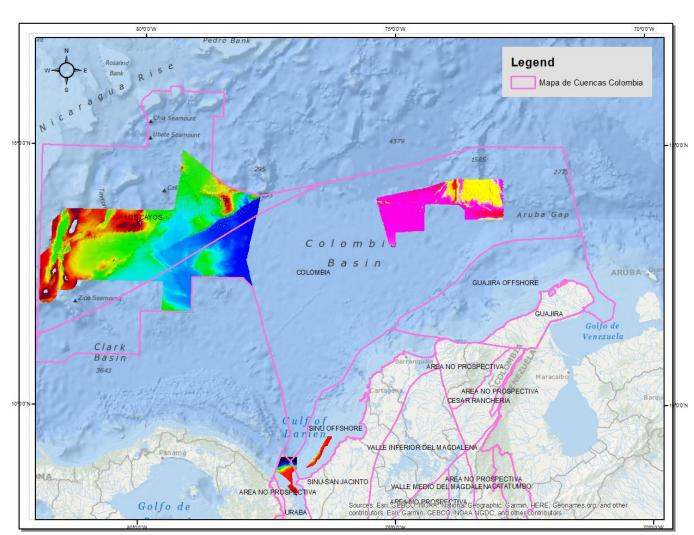
#### **Deriverables:**

Surfaces in format Csar, Data Hidrographic Data XYZ, Maps GeoTIFF, Backscatter y Geodata Base of the information.

### Contract No. 245 DIMAR – ANH Year 2018







#### **Contract Value:**

\$ 29.746.470.000 M/CTE / \$14.431.843.538= **\$ 44.178.313.538** 

Acquired Area: 160.531,7 km<sup>2</sup> MB.

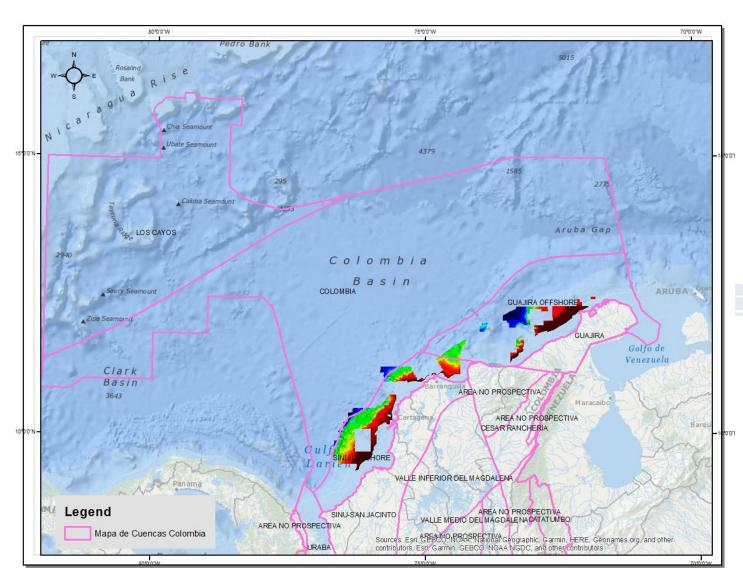
#### **Deriverables:**

Surfaces in format Csar, Point Cloud XYZ, SBP Data, Reports: Characterization of Underwater Geoforms, Identification of Sedimentary Strata, Backscatter, Oceanographic Characterization. Maps ANH DIMAR database integration.

#### Contract No. 407 DIMAR – ANH Year 2019







#### **Contract Value:**

\$ 20.000.000 M/CTE

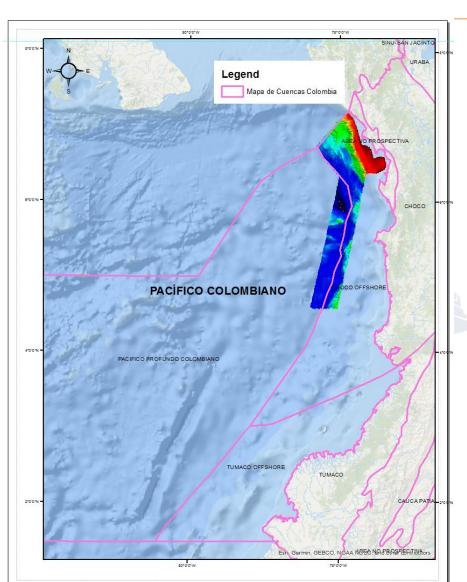
Acquired Area: 16.531,45 km2 (3.508,45 km2 shallows/ 13.023,0 km² deep water) MB.

#### **Deriverables:**

Surfaces in format Csar, Point Cloud XYZ, SBP Data, Reports: Characterization of Underwater Geoforms, Identification of Sedimentary Strata, Backscatter. Maps ANH DIMAR database integration and Operating Companies.







**Contract Value:** 

\$ 5.167.999.400 M/CTE

Acquired Area: 12.011 km<sup>2</sup> MB.

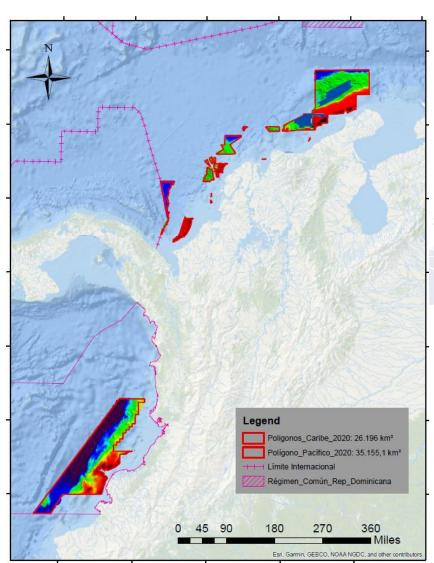
#### **Deriverables:**

Surfaces in format Csar, Point Cloud XYZ, SBP Data, Reports: Characterization of Underwater Geoforms, Identification of Sedimentary Strata, Backscatter

### Contract No. 437 DIMAR – ANH Year 2020







**Contract Value:** 

\$ 19.020.093.000 M/CTE

Acquired Area: 61.346,1 km<sup>2</sup> MB. (26.191 km<sup>2</sup> Caribe / 35.151,1 km<sup>2</sup> Pacífico)
1.406 MNL SBP

#### **Deriverables**:

Surfaces in format Csar, Point Cloud XYZ, SBP Data, Reports: Characterization of Underwater Geoforms, Identification of Sedimentary Strata, Backscatter.

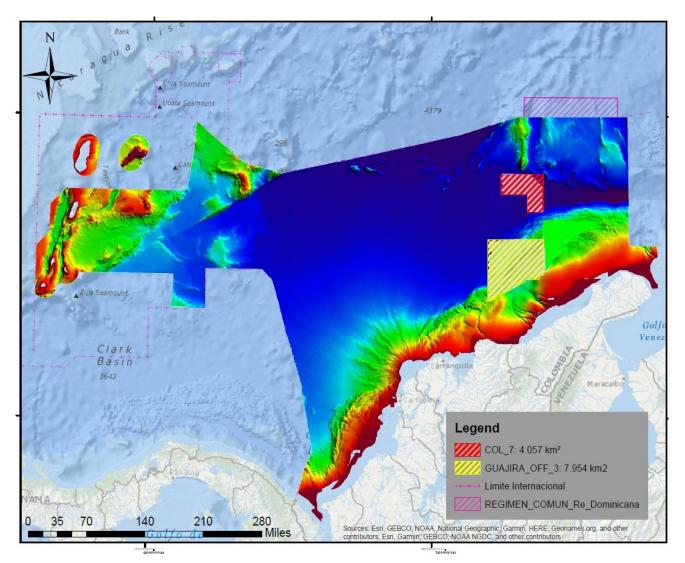
## ANH-DIMAR inter-administrative contracts A NIH





Contract / Agreement	Object	Study Area	Value
Agreement 018 de 2007	Acquisition and processing of high resolution bathymetric information in the offshore basin of the Colombian Pacific.	8.595 km²	\$12.000.164.460,00
Contract 169 de 2014	Acquisition and processing of high resolution bathymetric information in deep and shallow waters of the Colombian Caribbean.	92.028 km²	\$17.939.570.880,00
Contract 245 de 2018	Acquisition and processing of multibeam meteoceanographic and bathymetric base information in the Colombian Caribbean.	160.531,45 km²	\$44.178.313.538,00
Contract 407 de 2019	Acquisition and processing of multibeam bathymetric information, backscatter and integration of the information available in the EPIS and DIMAR databases, in the Colombian Caribbean Sea.	16.531,6 km²	\$20.000.000,00
Contract 692 de 2019	Acquisition and processing of multibeam bathymetric information, backscatter and SBP in waters of the Colombian Pacific.	12.215 km²	\$5.167.999.400,00
Contract 429 2019	Prospectivity evaluation based on the geochemical characterization of bottom samples Piston Core, Heat Flow and modeling of oil systems in the Colombian Caribbean.	45 puntos	\$15.700.000.000,00
Contract 437 de 2020	Acquisition and processing of multibeam bathymetric information, backscatter and SBP, in the Colombian Caribbean and Pacific.	61.351,1 km²	\$19.020.093.000,00
		351.216 km²	\$102.997.903.002

## **Future Projects Year 2021**







**Área:** 12.011 km² de MB.

#### **Deriverables:**

Surfaces in format Csar, Point Cloud XYZ, SBP Data, Reports: Characterization of Underwater Geoforms, Identification of Sedimentary Strata, Backscatter

"Consolidemos nuestro país marítimo"













**Caribbean Oceanographic and Hydrographic Research Center** 

## Science and Sovereignty